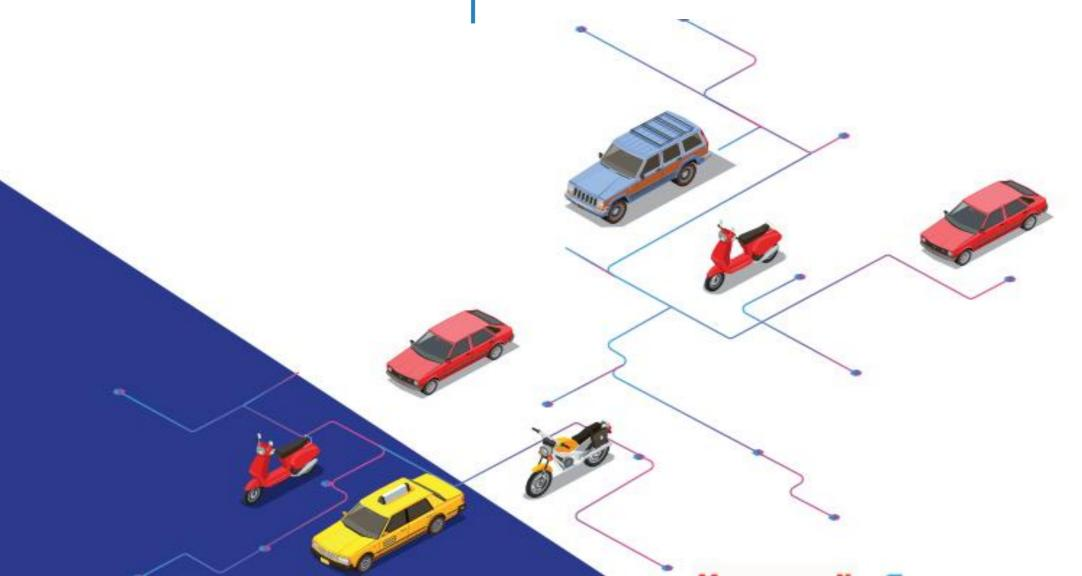



VEHICLE DETECTION SOLUTIONS

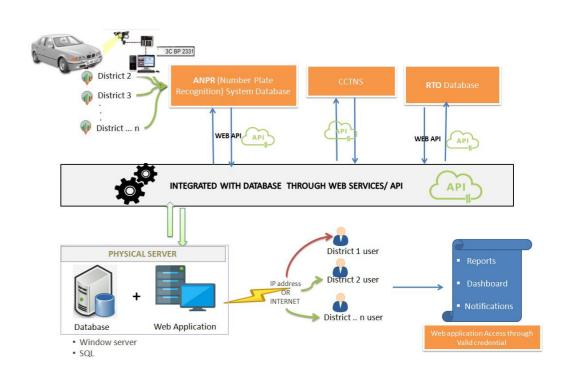


VEHICLE DETECTION SOLUTION

Solution is used as assistance support for the enforcement of the law and also for ensuring the road safety by providing the real-time transport flow. System interacts with databases and converted into decision making outcome to reduces crime rates, improve tracking and monitoring.

System design and developed through integration with ANPR camera, CCTNS, DAIL 100 and Transport Database.





FEATURES- VEHICLE DETECTION SOLUTION

- •Vehicle Historical Location
- Vehicles Alerts and alarms
- •Create SOP to generation for desired out come
- •Immediate notification to nearest station through SMS, mail
- •Track victims location history logs in Google map
- •Live vehicle Movements on Graph
- •Calculate Traffic load
- •Inter Connectivity entire State
- •Impossible Space time
- •Identify Non standard number plate format vehicle
- On single click Challan generation
- Search a vehicle by multiple by Date/time/Location/color
- Web and Mobile based accessibility
- •Abnormality reports like duplicate vehicle on running on road, suspected vehicles many mores.....



Reduces crime rates in city through ANPR Vehicle Detection Solution



Solution Helps in

Provides facility of Single window surveillance

Reduces crime

Rate %

REDUCE INVESIGATION TIME

Help to Increase Case/FIR
Solve Completion time



Response time

Mobile apps helps to improve team responses



Team Collaboration

Police can work together with our collaboration tools.



Digitized Record

With Integration all records get digitized and accessible by all users

BENEFITS-VEHICLE DETECTION SOLUTION

EASY CONFIGURATION:

Highly configurable with all type surveillance systems, Easy configuration of vehicle alert rules to track any suspected vehicle.

ALERTS & NOTIFICATION:

Raises alarms on identification of suspected or theft vehicles. Send mails & SMS to vehicle owner after identifying non-standard number plates.

TRAFFIC & VIOLENCE CONTROL:

Through live vehicle movement on Google maps and traffic load on roads & signal detection system it allows one to have a control view on road activities.

SIMPLIFY ACCESS:

Easy access to web login and mobile application login with personalized user id and password.

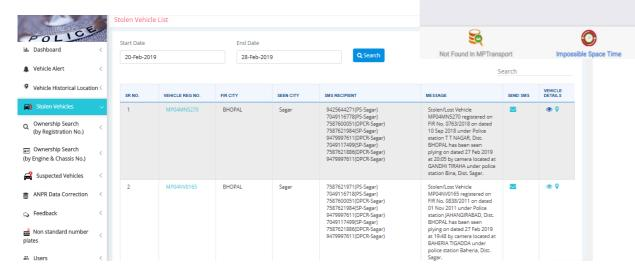
REAL - TIME REPORTS:

Real time alerts for stolen or suspected vehicles, live traffic load and suspicious movement update.

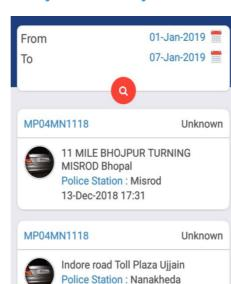
VDP Screens



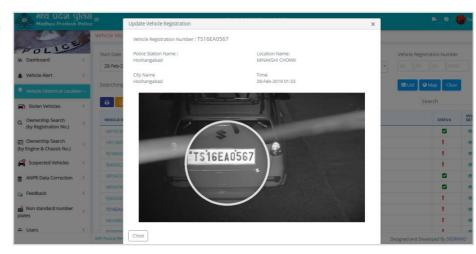
Login



Impossible space time



13-Dec-2018 17:30



Magnify Number plate



Geo Location

